

FILED IN THE OFFICE OF THE CITY CLERK THIS _____ DAY OF _____ 2017.

PHILLIP SCOLLICK CITY CLERK CITY OF SAN MARCOS, STATE OF CALIFORNIA

I HERBY CERTIFY THAT THE MAP SHOWING BOUNDARIES AND TERRITORIES TO BE ANNEXED TO COMMUNITY FACILITIES DISTRICT 98-02, CITY OF SAN MARCOS, COUNTY OF SAN DIEGO, STATE OF CALIFORNIA, WAS APPROVED BY THE CITY COUNCIL OF THE CITY OF SAN MARCOS AT A REGULAR MEETING THEREOF HELD ON THE _____ DAY OF _____, 2017 BY ITS RESOLUTION NO. 2017-____.

PHILLIP SCOLLICK CITY CLERK CITY OF SAN MARCOS, STATE OF CALIFORNIA

FILE NO. 2017-_____

FILED THIS _____ DAY OF _____, 2017 AT _____, 2017 AT _____, O'CLOCK IN BOOK _____, PAGE _____ OF MAPS OF ASSESSMENT AND COMMUNITY DISTRICTS IN THE OFFICE OF THE COUNTY RECORDER OF THE COUNTY OF SAN DIEGO, STATE OF CALIFORNIA.

ERNEST J. DRONENBURG JR., COUNTY RECORDER

BY: DEPUTY COUNTY RECORDER

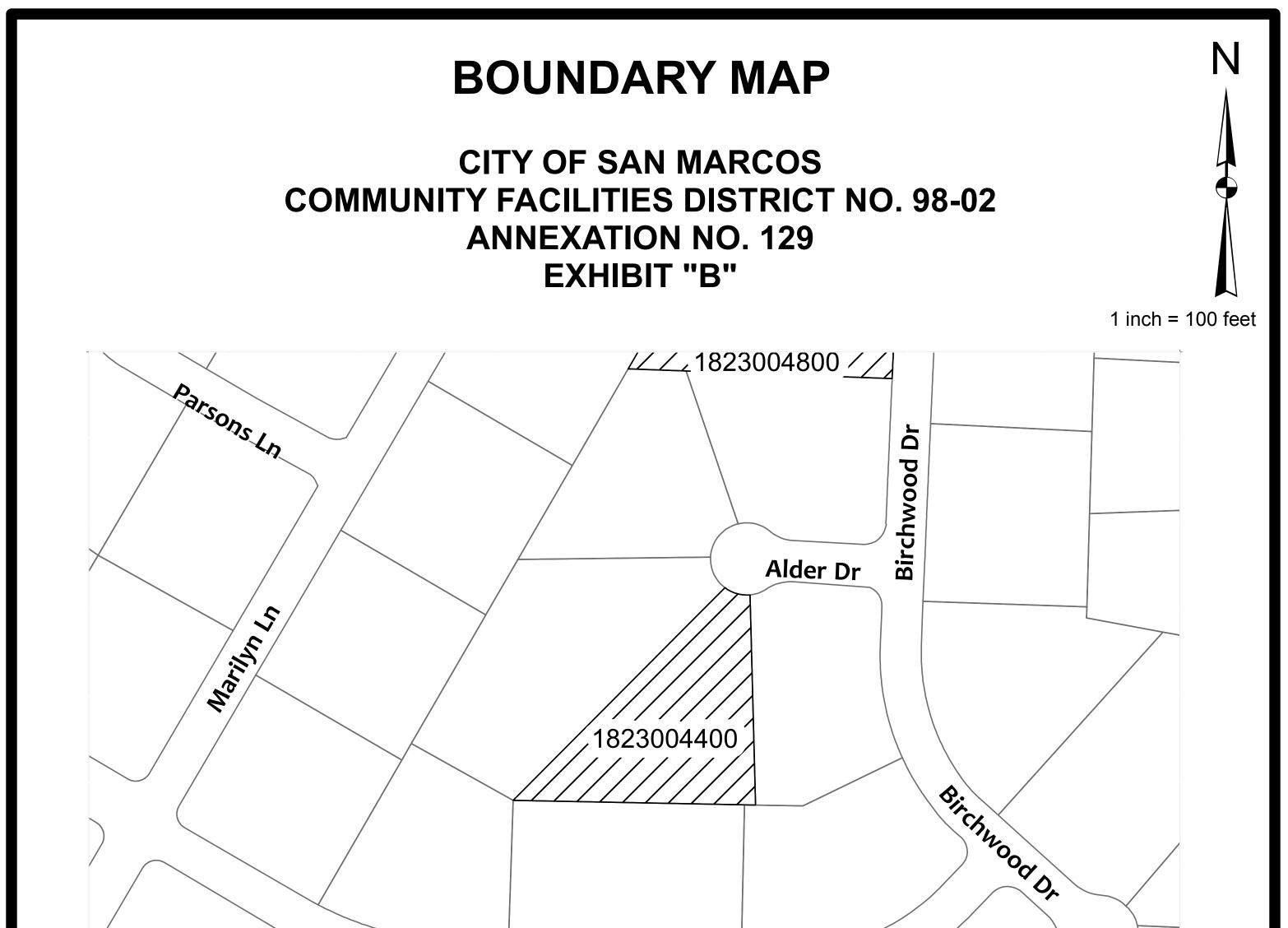
SHEET 1 OF 6

Legend

Annexation Boundary







	Cox Rd	
		· ·

FILED IN THE OFFICE OF THE CITY CLERK THIS _____ DAY OF _____ 2017.

PHILLIP SCOLLICK CITY CLERK CITY OF SAN MARCOS, STATE OF CALIFORNIA

I HERBY CERTIFY THAT THE MAP SHOWING BOUNDARIES AND TERRITORIES TO BE ANNEXED TO COMMUNITY FACILITIES DISTRICT 98-02, CITY OF SAN MARCOS, COUNTY OF SAN DIEGO, STATE OF CALIFORNIA, WAS APPROVED BY THE CITY COUNCIL OF THE CITY OF SAN MARCOS AT A REGULAR MEETING THEREOF HELD ON THE _____ DAY OF _____, 2017 BY ITS RESOLUTION NO. 2017-____.

PHILLIP SCOLLICK CITY CLERK CITY OF SAN MARCOS, STATE OF CALIFORNIA

FILE NO. 2017-_____

FILED THIS _____ DAY OF _____, 2017 AT _____, 2017 AT _____, O'CLOCK IN BOOK _____, PAGE _____ OF MAPS OF ASSESSMENT AND COMMUNITY DISTRICTS IN THE OFFICE OF THE COUNTY RECORDER OF THE COUNTY OF SAN DIEGO, STATE OF CALIFORNIA.

ERNEST J. DRONENBURG JR., COUNTY RECORDER

BY: DEPUTY COUNTY RECORDER

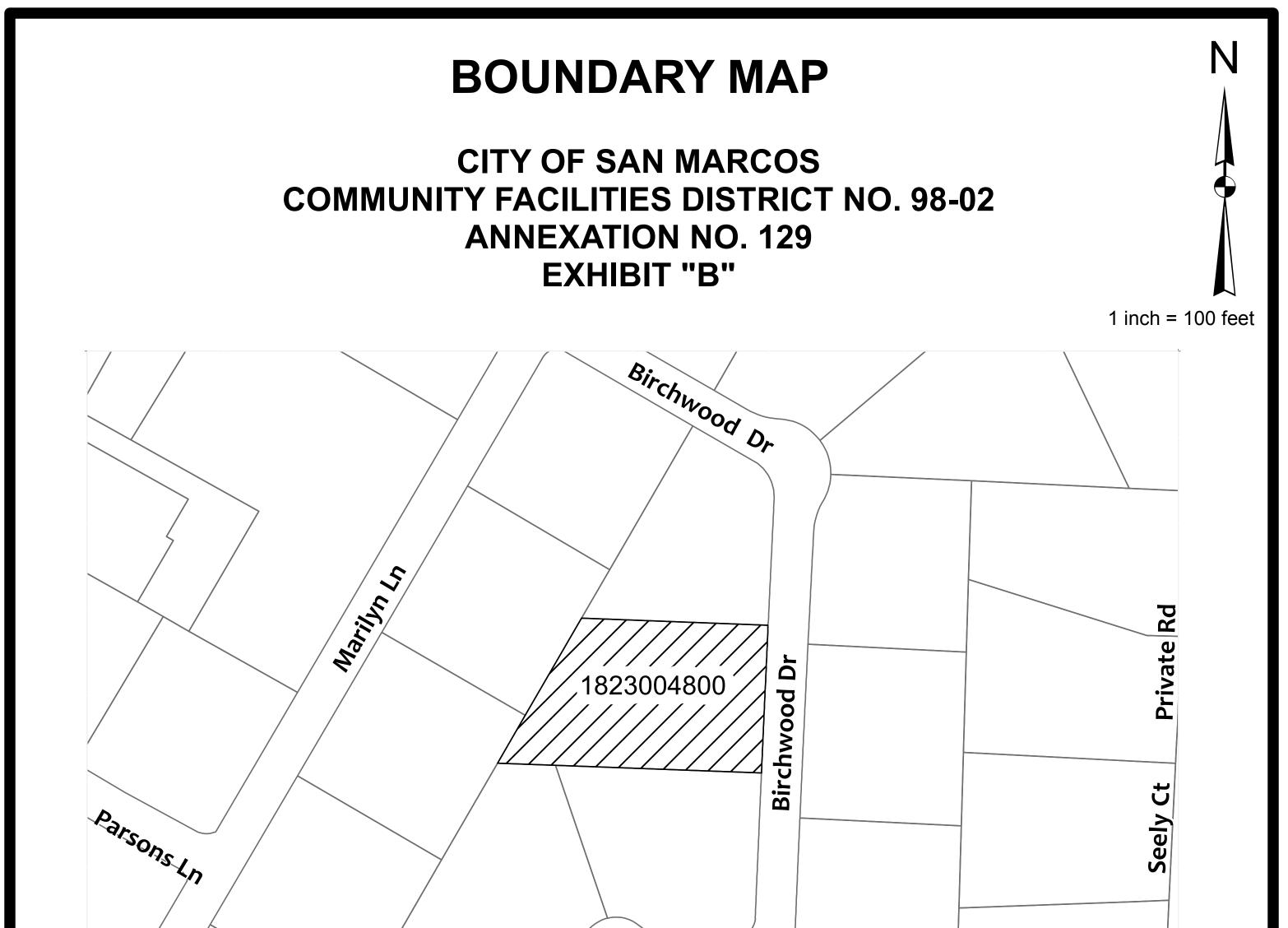
SHEET 2 OF 6

Legend

Annexation Boundary




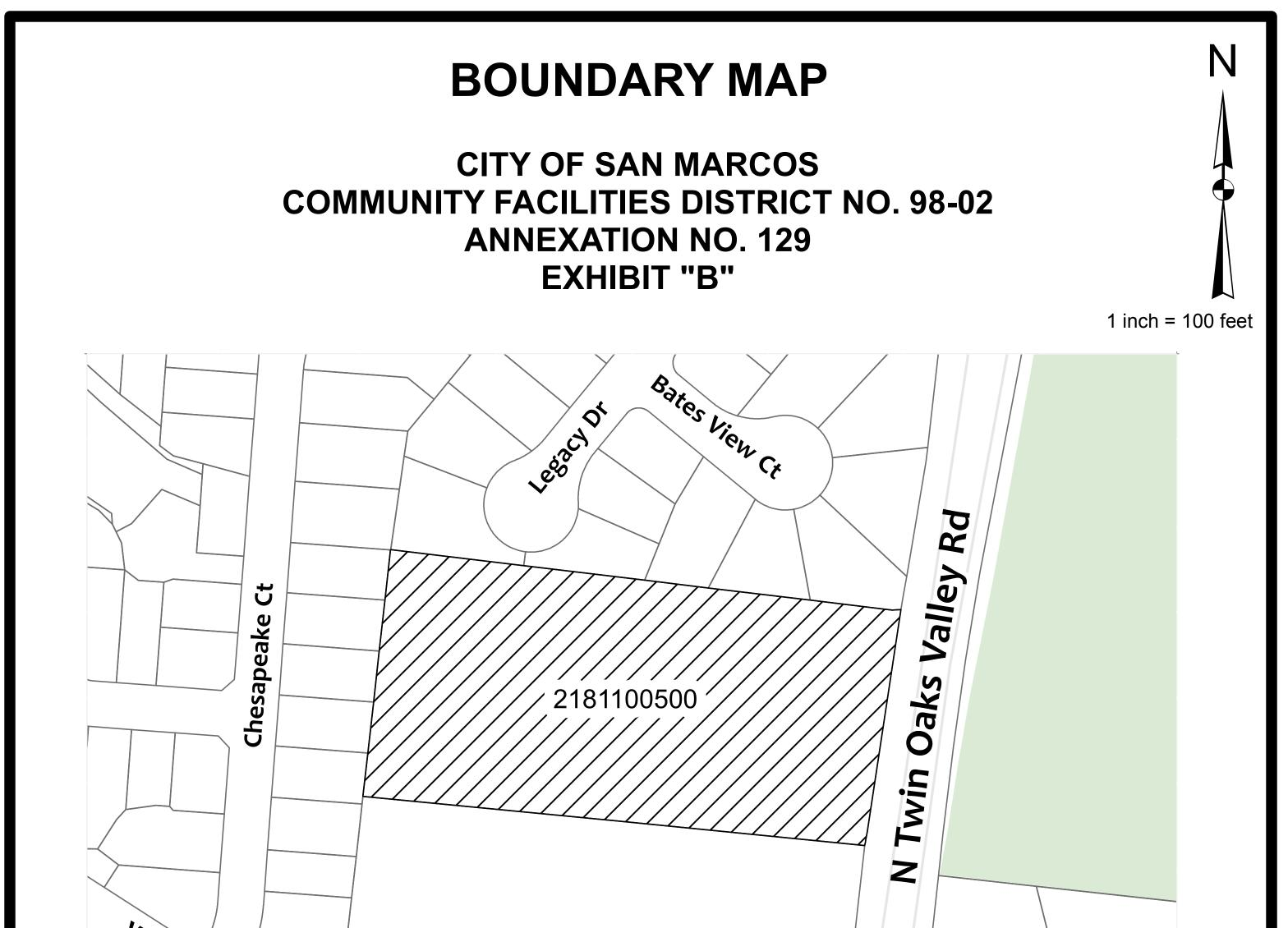




	Alder Dr 1823004400	
FILED IN THE OFFICE OF THE CITY CLERK TH 2017.	HIS DAY OF	
PHILLIP SCOLLICK CITY CLERK CITY OF SAN MARCOS, STATE OF CALIFORN	 IA	
I HERBY CERTIFY THAT THE MAP SHOWING E ANNEXED TO COMMUNITY FACILITIES DISTR OF SAN DIEGO, STATE OF CALIFORNIA, WAS CITY OF SAN MARCOS AT A REGULAR MEETII OF, 2017 BY ITS RESOLU	ICT 98-02, CITY OF SAN MARCOS, COUNTY APPROVED BY THE CITY COUNCIL OF THE NG THEREOF HELD ON THE DAY	
PHILLIP SCOLLICK CITY CLERK CITY OF SAN MARCOS, STATE OF CALIFORN	 IA	
FILE NO. 2017		
FILED THIS DAY OF O'CLOCK IN BOOK, PAGE DISTRICTS IN THE OFFICE OF THE COUNTY F STATE OF CALIFORNIA.	, 2017 AT OF MAPS OF ASSESSMENT AND COMMUNITY RECORDER OF THE COUNTY OF SAN DIEGO,	
ERNEST J. DRONENBURG JR., COUNTY RECORDER		
BY: DEPUTY COUNTY RECORDER		Legend
		Annexation Boundar
	SHEET 3 OF 6	CITY OF SAN MARCOS









FILED IN THE OFFICE OF THE CITY CLERK THIS _____ DAY OF _____ 2017.

PHILLIP SCOLLICK CITY CLERK CITY OF SAN MARCOS, STATE OF CALIFORNIA

I HERBY CERTIFY THAT THE MAP SHOWING BOUNDARIES AND TERRITORIES TO BE ANNEXED TO COMMUNITY FACILITIES DISTRICT 98-02, CITY OF SAN MARCOS, COUNTY OF SAN DIEGO, STATE OF CALIFORNIA, WAS APPROVED BY THE CITY COUNCIL OF THE CITY OF SAN MARCOS AT A REGULAR MEETING THEREOF HELD ON THE _____ DAY OF _____, 2017 BY ITS RESOLUTION NO. 2017-____.

PHILLIP SCOLLICK CITY CLERK CITY OF SAN MARCOS, STATE OF CALIFORNIA

FILE NO. 2017-_____

FILED THIS _____ DAY OF _____, 2017 AT _____, 2017 AT _____, OF MAPS OF ASSESSMENT AND COMMUNITY DISTRICTS IN THE OFFICE OF THE COUNTY RECORDER OF THE COUNTY OF SAN DIEGO, STATE OF CALIFORNIA.

ERNEST J. DRONENBURG JR., COUNTY RECORDER

BY: DEPUTY COUNTY RECORDER

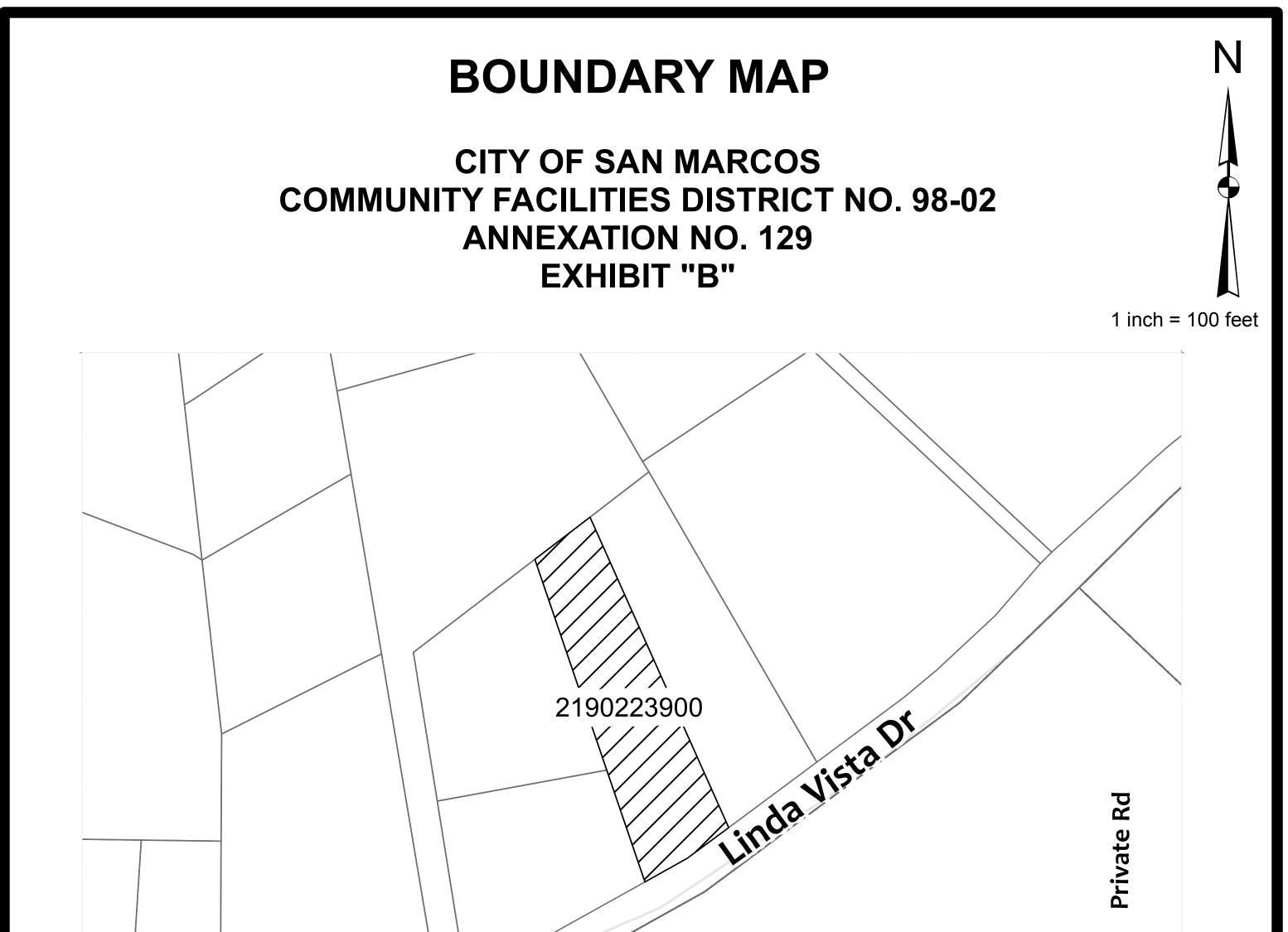
SHEET 4 OF 6

Legend

Annexation Boundary




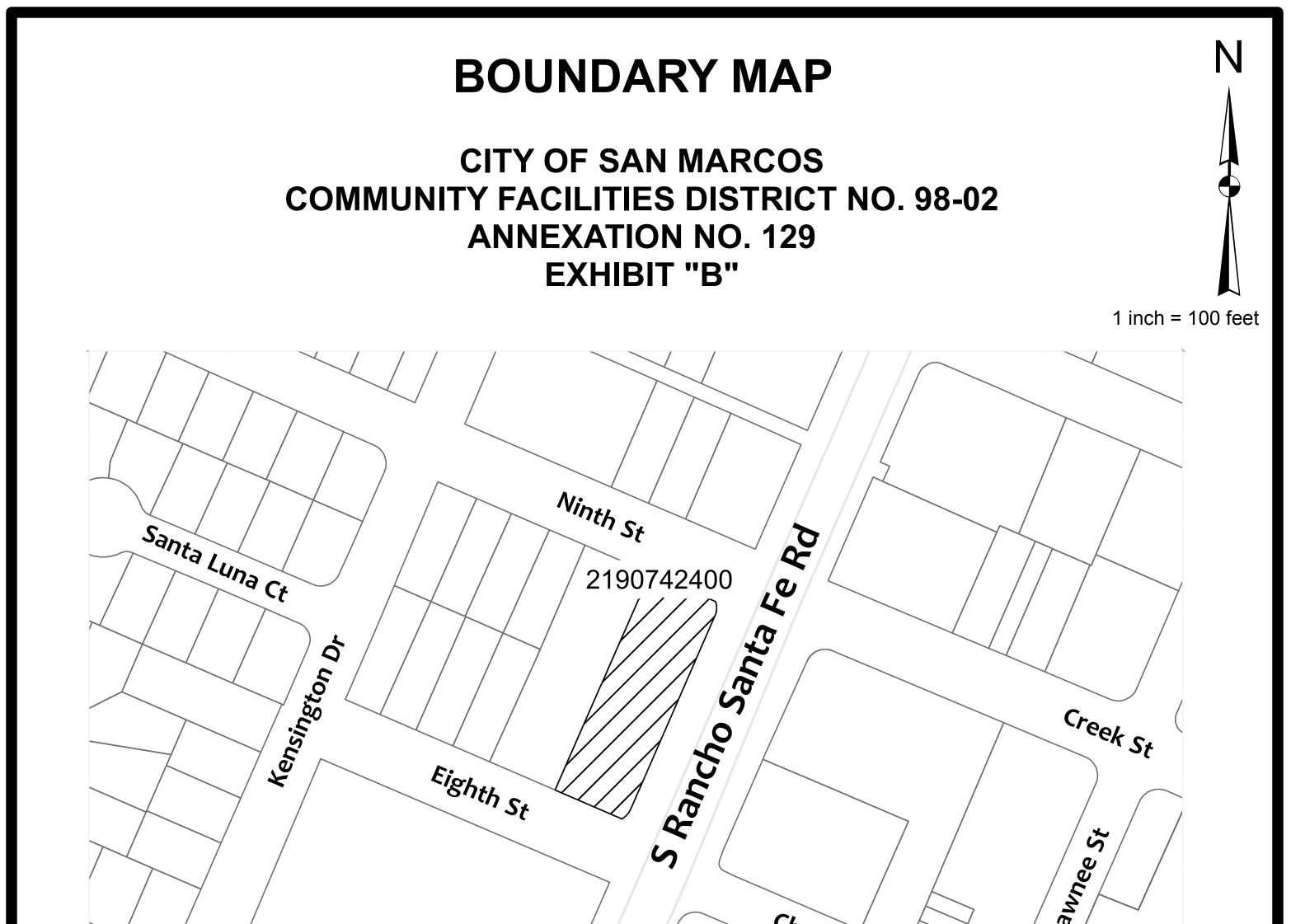




F	Private Rd
FILED IN THE OFFICE OF THE CITY CLERK THIS DAY OF 2017.	
PHILLIP SCOLLICK CITY CLERK CITY OF SAN MARCOS, STATE OF CALIFORNIA	
I HERBY CERTIFY THAT THE MAP SHOWING BOUNDARIES AND TERRITORIES TO BE ANNEXED TO COMMUNITY FACILITIES DISTRICT 98-02, CITY OF SAN MARCOS, COUNTY OF SAN DIEGO, STATE OF CALIFORNIA, WAS APPROVED BY THE CITY COUNCIL OF THE CITY OF SAN MARCOS AT A REGULAR MEETING THEREOF HELD ON THE DAY OF, 2017 BY ITS RESOLUTION NO. 2017	
PHILLIP SCOLLICK CITY CLERK CITY OF SAN MARCOS, STATE OF CALIFORNIA	
FILE NO. 2017	
FILED THIS DAY OF, 2017 AT, 2017 AT O'CLOCK IN BOOK, PAGE OF MAPS OF ASSESSMENT AND COMMUNITY DISTRICTS IN THE OFFICE OF THE COUNTY RECORDER OF THE COUNTY OF SAN DIEGO, STATE OF CALIFORNIA.	
ERNEST J. DRONENBURG JR., COUNTY RECORDER	
BY: DEPUTY COUNTY RECORDER	Legend
	Annexation Boundary
SHEET 5 OF 6	CITY OF SAN MARCOS







S Cherokee St
FILED IN THE OFFICE OF THE CITY CLERK THIS DAY OF 2017.
PHILLIP SCOLLICK CITY CLERK CITY OF SAN MARCOS, STATE OF CALIFORNIA
I HERBY CERTIFY THAT THE MAP SHOWING BOUNDARIES AND TERRITORIES TO BE ANNEXED TO COMMUNITY FACILITIES DISTRICT 98-02, CITY OF SAN MARCOS, COUNTY OF SAN DIEGO, STATE OF CALIFORNIA, WAS APPROVED BY THE CITY COUNCIL OF THE CITY OF SAN MARCOS AT A REGULAR MEETING THEREOF HELD ON THE DAY OF, 2017 BY ITS RESOLUTION NO. 2017
PHILLIP SCOLLICK CITY CLERK CITY OF SAN MARCOS, STATE OF CALIFORNIA
FILE NO. 2017
FILED THIS DAY OF, 2017 AT O'CLOCK IN BOOK, PAGE OF MAPS OF ASSESSMENT AND COMMUNITY DISTRICTS IN THE OFFICE OF THE COUNTY RECORDER OF THE COUNTY OF SAN DIEGO, STATE OF CALIFORNIA.

ERNEST J. DRONENBURG JR., COUNTY RECORDER

BY: DEPUTY COUNTY RECORDER

SHEET 6 OF 6

Legend

Annexation Boundary



